

# State of GeoNetwork







Florent Gravin Jeroen Ticheler

## The FOSS metadata catalog



#### What is GeoNetwork?

- Very comprehensive metadata editing and management tool
- The glue in a Spatial Data Infrastructure
- The Basic Building Blocks:

ISO TC211 Standards

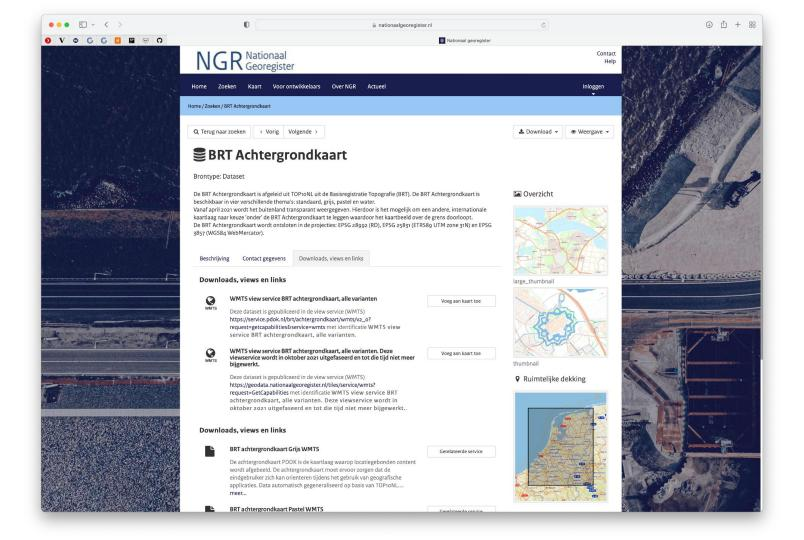
OGC Standards (Open Geospatial Consortium)

#### **Project history**

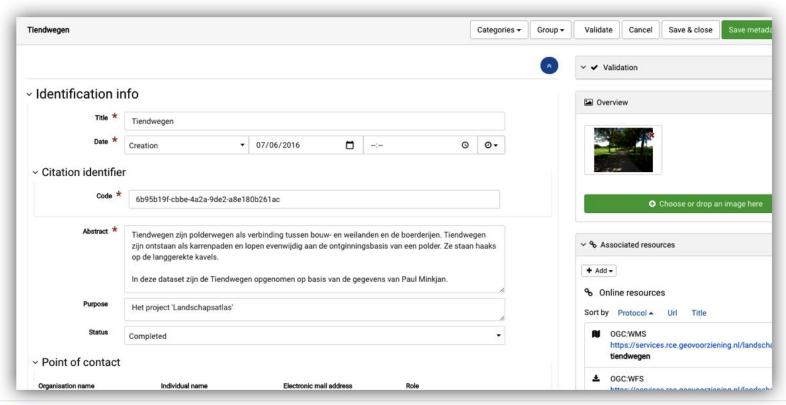
Started in 2000 at Food and Agriculture Organization (FAO-UN)

- Code and issues on github
- ~1000 downloads per month

- Active global developer and user community
- ~85% of the current national INSPIRE end-points

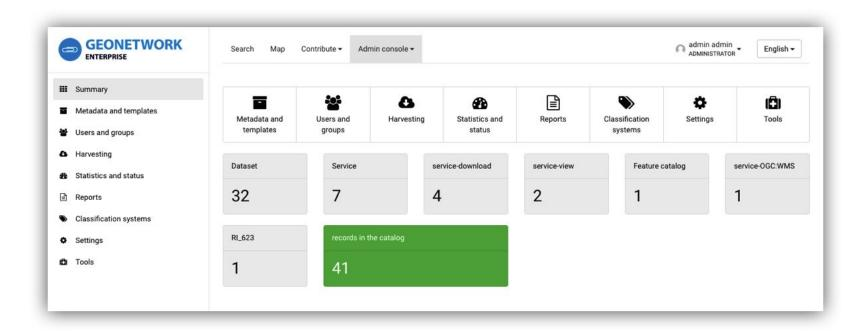


## Powerful Metadata Editor





## Administrative Interface





#### **OSGeo Project since 2007**



#### **GeoNetwork PSC**

7 active members

Jo Cook
Jose Garcia
Paul van Genuchten
Florent Gravin
Simon Pigot
François Prunayre
Jeroen Ticheler

1 monthly meeting

#### Where are we now

3.12.10

Long term support (sustained through GeoCat GeoNetwork Enterprise)

4.2.4

Last stable branch

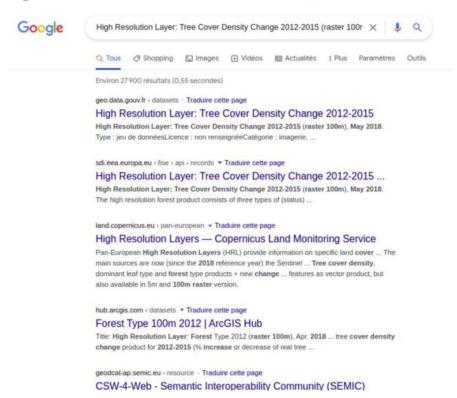
## **Implementing Standards**





International
Organization for
Standardization

# **OGC:API** Records - Improve discoverability



Search GIS data

→ Find GIS data

#### **OGC API Records**

Meeting in London (2022)

Meeting in Bussigny (2023)

Meet with the OGC community

Facets proposal



## **OGC API Records Part I core (draft)**

#### ogc-api-records microservice

```
GET {root}/conformance

GET {root}/collections

GET /collections/{collectionId}

GET {root}/collections/{collectionid}/items

GET {root}/collections/{collectionid}/items/{recordid}
```




#### **OGC API Records**

#### **Output formats**

- HTML
- XML (ISO19139, ISO19115-3)
- JSON
- RSS
- DCAT
- Turtle
- Schema.org

# **Supporting the INSPIRE Directive**



#### The JRC INSPIRE Portal project

- Project to replace the existing EU Geoportal with GeoNetwork opensource
- 4 new components developed for GeoNetwork 4
- Operational since the last reporting period (December 2022)

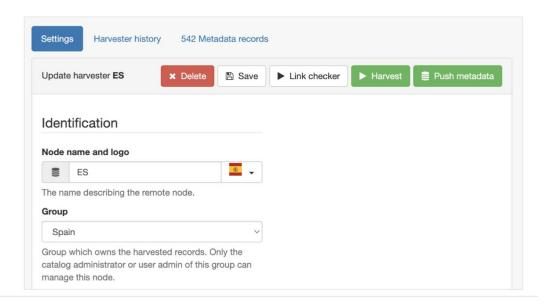
#### **Architecture** Browser Start Harvest Step 1 Orchestrator GeoNetwork ("microService") **CSW** Harvester ("microService") Postgres & ActiveMQ Postgres & Elastic Step 2 Step 3 Link Checker Ingester ("microService") ("microService") Internet



Added a new harvester type: Remote CSW harvester, to configure the CSW servers of the member states to harvest

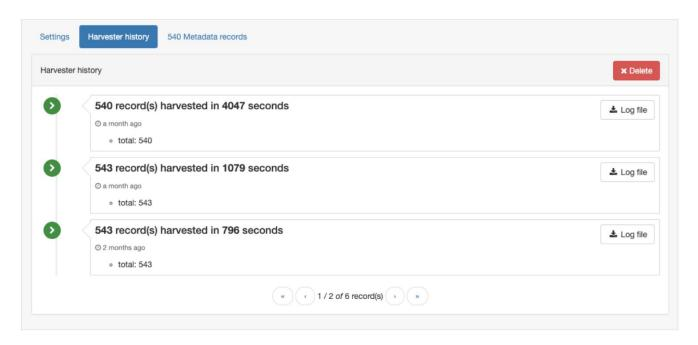
- URL of the server to harvest
- CSW filter configuration
- Error conditions handling
- etc.







Provides access to the harvester execution history



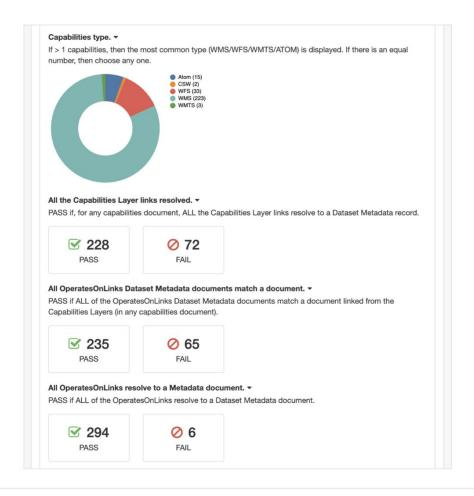


And statistics about the metadata harvested, including:

- Date of the harvesting
- Number of metadata records harvested
- Number of metadata per type: datasets / series / services
- Downloadable datasets
- Viewable datasets









#### Other developments for GeoNetwork Version 4

- User interface improvements with better web accessibility support
- Security / library upgrades: Spring 5, JPA 2, Quartz, MySQL, Guava, Log4j2
- OpenAPI support for API documentation
- AngularJS & Bootstrap upgrade
- Java 11 support (to be merged)

#### **Version 4 - Latest Features**

- Support for OAuth2 OpenId Connect Single Sign-on and
- Support for OIDC Bearer tokens

(tested with Azure Active Directory and KeyCloak)

Many fixes and improvements in the main branch, improving the stability

#### The vision

User experience first!

Address modern use cases

Data centric

Embrace open data world

Become a data platform



#### geonetwork-ui

"From old fashioned SDI to blazing UIs"

"What you've ever missed within your SDI"

User Experience centric

Framework to build components & applications for data/metadata purposes.

# **Eco-system**



## Core

core-geonetwork

#### Micro services

geonetwork-microservices

# User experience geonetwork-ui

#### The Datahub

#### v1.0.3

- Activity feed
- Key figures
- Search filters
- Favorites
- Geospatial boost
- Entry by organisation
- Web components

#### **Coming**

- Dataviz
- Configurable filters
- Edition Dashboard
- Metadata quality widget
- Quick filters (focus)
- Backoffice

#### Toutes les données publiques des Hauts de France

ex: cadastre, littoral, antennes

Les plus récentes

Les plus appréciées

ACCUEIL DONNÉES ORGANISATIONS

#### Fil d'activité



#### Quelques chiffres





Cherchez des données cartographiques en Auvergne-Rhône-Alpes avec le CRAIG

x: cadastre, littoral, antennes

ACCUEIL DONNÉES

**ORGANISA** 

#### The Datahubs





















#### The editor

"Make metadata accessible to everyone"

"Forget about metadata schemas"

"Build your own editor"



# The community





# More on GeoNetwork this week



#### **GeoNetwork Orientation and Demo**

Today at 15:00–15:30 (Europe/Tirane), Drini

We look at what GeoNetwork is for

We peek under the hood

Look at examples of how GeoNetwork has been extended by organizations



#### Rethink geo/open metadata edition in GeoNetwork

Friday at 12:00–12:30 (Europe/Tirane), Outdoor Stage

New alternative UI as a facade on GN4 editing





#### Open Data Analytics API in GeoNetwork

Earlier today 12:00–12:30 (Europe/Tirane), Drini

GeoNetwork toward a Data platform



# Thank you!